Getting to Eungella Airlie Beach Proserpine Midge Point Seaforth Mt Ossa Hampder Eungella Mackay Gargett Marian **Broken River**

The drive from Mackay to Eungella takes a little over one hour travel time.

Sarina

The usual approach to Eungella from Mackay is along the scenic Pioneer Valley, following Mackay-Eungella Road.

When travelling south from Proserpine it is not essential to go all the way to Mackay. It is possible to leave the Bruce Highway to meet Mackay-Eungella Road at Marian, Mirani or Gargett townships.

When travelling north from Sarina however, it is guicker and easier to go via Mackay. If driving the Peak Downs Highway, it is advised to cut across from Eton to Marian.

Visit: www.eungella.com.au

Unique Diversity

Perched high on the Clarke

hub for one of Queensland's

most extensive protected areas

encompassing Eungella National

Eungella has a rich cultural history

magnificent sub-tropical rainforest

of gold mining, timber, dairying

and tourism. The National Park

showcases a huge expanse of

spanning rugged gorges and

escarpments. In addition to the

57km Mackay Highlands Great

Walk, there are 25kms of graded

walking tracks, featuring stunning


mountain and rainforest scenery.

Tracks range in length and level of

challenge from a 300m wheelchair

Park and Crediton State Forest.

Range, Eungella Township is the



Eungella has a historic pub, souvenir outlets, monthly markets, charming cafes, a local art gallery and a range of accommodation and camping options. Picnics in the crisp mountain air are popular at any of the well equipped picnic grounds.

Broken River is home to the platypus. It is here you will find viewing platforms, an information centre, amenities and cafe with refreshments. This part of Australia is recognised as the world's most reliable location for observing platypuses in the wild.





accessible track to an 8km oneway class 4 hike.

Eungella's native fauna ranges from Spotted Quolls, Eastern Long Neck Turtles, Possums, Paddymelons and the distinctively bright-blue Ulysses Butterfly. Birdwatchers will observe an abundance of species including the endemic Eungella Honeyeater.

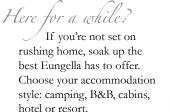
35 minutes drive south-west of the township is Eungella Dam, providing world class Sooty Grunter fishing (permits required), swimming, water activities and camping.

Here for the day?

Spending a day in Eungella is easy, both Peases Lookout and Sky Window offer spectacular views of the Pioneer Valley

> and a taste of the lush rainforest that makes Eungella so popular with visitors year-round. Make your way down to Broken River for the Platypus. These shy creatures are best seen early morning and late afternoon. Walking trail maps are also displayed here at the Information Centre. For those who enjoy scenic drives, a journey up Dalrymple Road or a wander around the Crediton Loop demonstrates the unusual mix of dairy land with

The road less travelled ... rainforest. Grab lunch at a cafe or food outlet, or perhaps enjoy a picnic at Sky Window, North Street Park, Broken River or Eungella Dam. After a hard day of leisure, why not enjoy a cold beverage to help you take in the fantastic hinterland views on offer. If time permits, stay for dinner and watch the sunset.



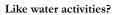
Looking to explore?



Camping at Broken River Bush Camp

Venture deeper into Eungella National Park on one of the longer trails that extend between Eungella, Broken River and Crediton. Avid photographers have no shortage of moments to capture in this beautifully changing environment. Go off the beaten track to: Finch Hatton Gorge with it's waterfalls; The Diggings (4WD only); or beyond Eungella Dam to either Mt. Britton,

Nebo or Collinsville (4WD recommended).




Take the half-hour drive out to Eungella Dam, camp if you like and bring your bathers, boat, canoe and windsurfer. Fishing is available if you have a permit.

Step back in time!

History information boards are on display

at most businesses and community facilities throughout the area. Further information is available at www.history.eungella.com.au



Approximately an hour west of Mackay, Eungella boasts a unique environment.

Where else can you see platypus in the wild, choose from 25kms of bush walking tracks in sub-tropical rainforest and experience great food and accommodation with mountain top views? Eungella is the perfect destination for a day trip or extended relaxing stay.

www.eungella.com.au



Directory

Accommodation

- 2. Eungella Mountain Edge Escape
- 8. Eungella Cabins
- 9. The Eungella Chalet
- 15. Broken River Mountain Resort

Camping

- 4. Eungella Hub (hot showers)
- 13. The Diggings (4WD only)
- 16. Broken River Bush Camp
- 19. Fern Flat
- 24. Diamond Ridge (Hipcamp.com)
- 26. Crediton Hall Campground

Food and dining

- 7. Eungella Breakaway
- 9. The Eungella Chalet
- 12. Cafe Eden
- 15. Broken River Mountain Resort
- 20. Platypus Lodge Restaurant

Gifts and souvenirs

- 9. The Eungella Chalet
- 14. Cedar Gallery
- 21. Broken River Kiosk

Lookouts

- 1. Peases Lookout
- 6. Goodes Lookout
- 11. Sky Window Lookout
- 25. Rose's Lookout

Platypus viewing

- 17. Platypus Viewing Platform
- 18. Platypus Viewing Area

Other

- 3. North Street Park
- 4. Eungella Hub
- 5. Tennis Court
- 10. Eungella State Primary School
- 21. Visitor Information Centre
- 22. Cloudbreak Lowlines
- 23. Crediton Track Access

Scenic drives and walks



Dalrymple Road

Crediton Loop Road

***** National Park Walking Tracks

Bird watching

Download a comprehensive list of the 227 birds identified at Eungella from www.eungella.com.au and check them off as you go!

Accommodation









Camping and community



• HALL HIRE • Ideal for groups and conferences.

email: hallhire@eungella.com.au Eungella Hub, North Street



9am to 1pm

*EUNGELLA Markets



Visitor Information Centre Powered and unpowered sites Camping - Platypus Viewing - Walks Pet friendly • Pergola with BBQ Phone: (07) 4958 4745
Facebook.com/brokenriverkiosk Wheelchair accessible toilets Book at www.chc.eungella.com.au

Food and dining



Freshly made takeaway food Creamy homemade icecream Groceries, local milk and products

Ph: 07 4958 4689 SHORT STAY ACCOMMODATION eungellabreakaway@gmail.com

Cafe Eden

279 Diggings Road

9am - 2pm • Friday - Sunday

Weather dependant

0431 346 344





Platypus Lodge

Restaurant & Cafe

Waffles • Cooked Breakfasts

∙ Homemade Cakes • Ice Cream

Cafe style meals • Barista Coffee

Eungella National Park, Broken River

Phone: (07) 4958 4785

acebook.com/platypuslodgerestauran







Local produce

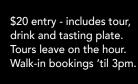


- · Locally delivered Grass-fed Beef
- Catered Farm Tours for Groups

Ph: 4958 4601 www.lowlinecattleuld.com.au







BOOK ONLINE AT:

cedar.gallery

This brochure is an initiative of the Eungella Business Group ©2025.